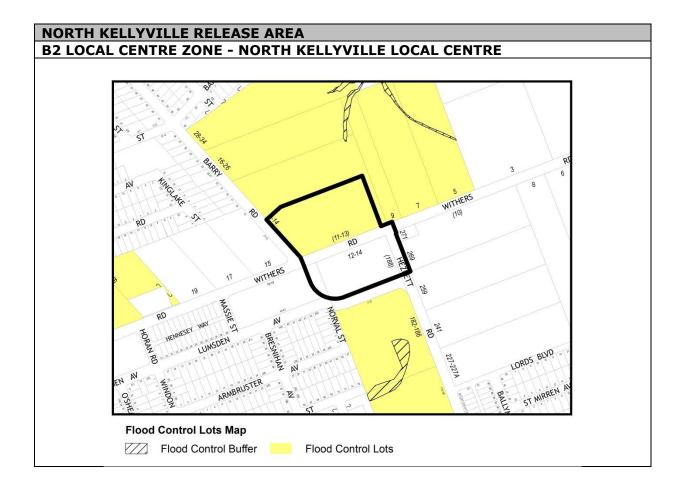
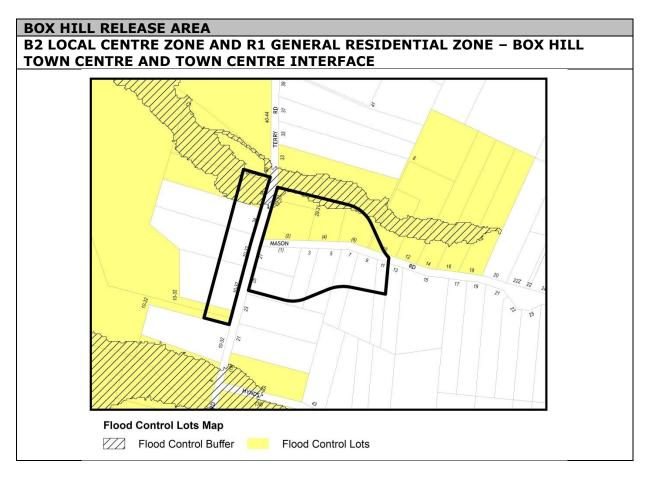
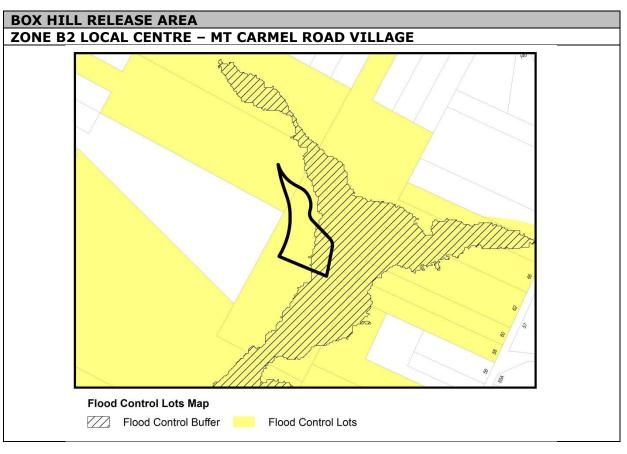
ATTACHMENT D: MAPS OF SUBJECT PROPERTIES IDENTIFIED AS FLOOD CONTROLLED LAND







ATTACHMENT E: MAPS OF SUBJECT PROPERTIES IDENTIFIED AS BUSHFIRE PRONE LAND

